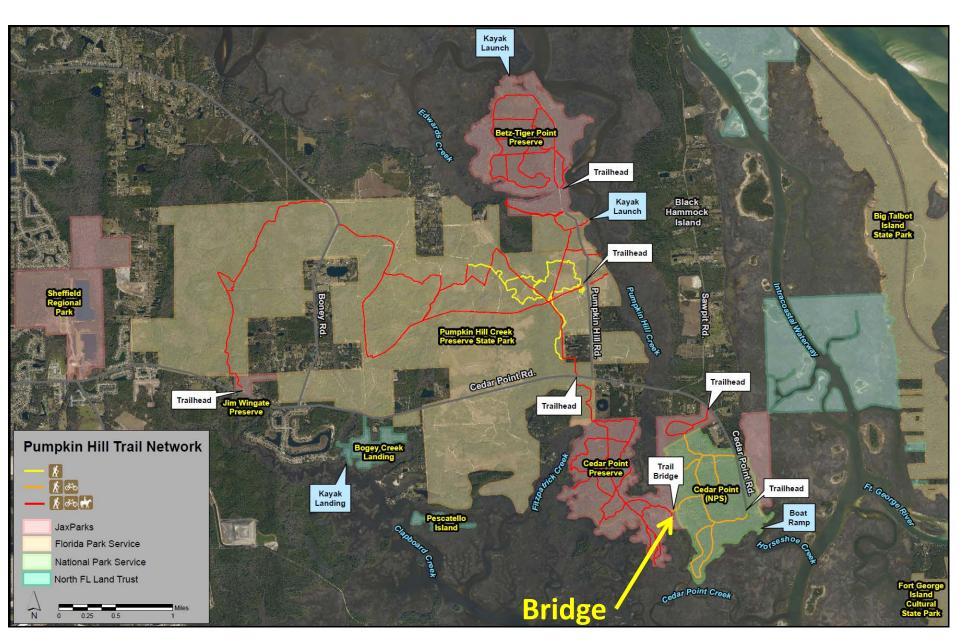
### Pumpkin Hill/Cedar Point/Betz-Tiger Point: Trail Network





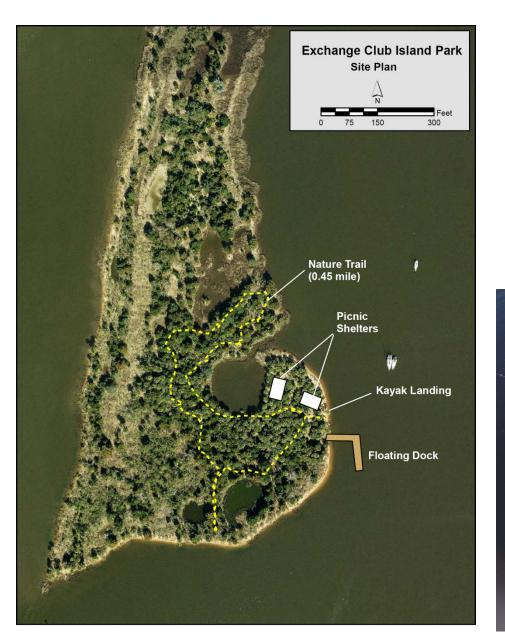



### 235' Trail Bridge over Pumpkin Hill Creek – Connect COJ & NPS





# **Exchange Club Island Park**





# **Current Facilities**

- ½ Mile Nature Trail (2015)
- Dock (2017)
- 2 Shelters (2018)

# **Future Facilities**

- More picnicking & trails
- Potential primitive camping






## Corkscrew Park (Northbank Riverwalk under Acosta Bridge)



## **Post Hurricane Irma**





#### Before

## Shore Bank





After

Before

### **Restroom Area**





#### Before

### **Retention Basin Area**





#### Before

### **Towards Pedestrian Bridge**





Before

### **Restroom Area**



Before

## **From Pedestrian Bridge**






#### Before

# **From Pedestrian Bridge**





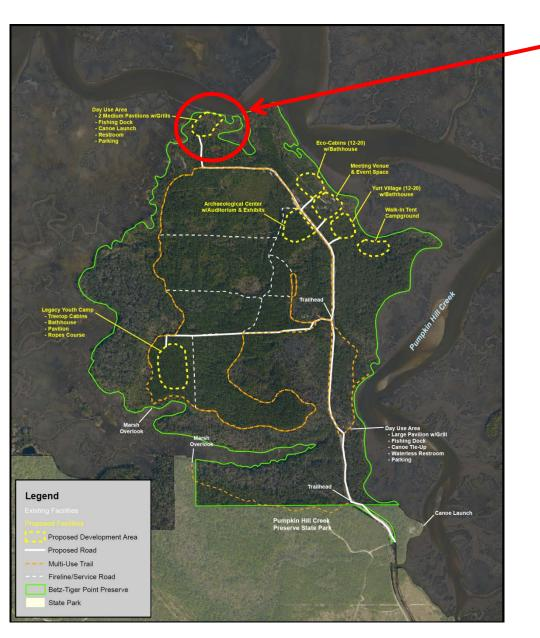
Before







### **Betz-Tiger Point Preserve: New Day Use Area Plans**



### Planned Facilities: Spring 2019

- 2 Shelters
- Fishing Platform
- Kayak Launch
- ¼ Mile Interpretive Trail (paved)
- Restroom
- Parking
- Road Extension



